




 <div>LHP1 FL195 GND</div>	Prohibited area with designator and vertical limits (Where lower limit is not indicated: GND)
 <div>LHR1 3500 GND</div>	Restricted area with designator and vertical limits (Where lower limit is not indicated: GND)
 <div>LHD17 3800 GND</div>	Danger area with designator and vertical limits (Where lower limit is not indicated: GND)
<div>  <div>LHTRA16 FL115 GND</div> </div> <div>  <div>LHTRA16 FL115 GND</div> </div>	Temporary reserved airspace with designator and vertical limits ( <i>Enroute Chart - ICAO; Visual Approach Charts - ICAO</i> )
 <div>LHNPZ1 FL660 9500</div>	Non-standard planning zone with designator and vertical limits